### **State TOD CIP Planning Funds (FY22)**

Figure 2-6 East Kapolei Neighborhood TOD Plan Public Review Draft Preferrer

## Request: Update the UH-West Oahu Non-Campus Lands Urban Design Plan

2021

2011 Urban Design Plan

(Nov 2011)

2017-8

State TOD

Strategic Plan

2019

East Kapolei stakeholders provide input on East Kapolei Neighborhood TOD Plan (2010)

2020

(December 2020)



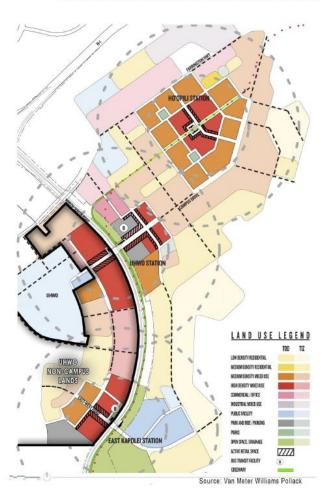
East Kapolei TOD Special District **Zoning & Zoning Map Recommendations** (to Planning **Commission & City Council)** 

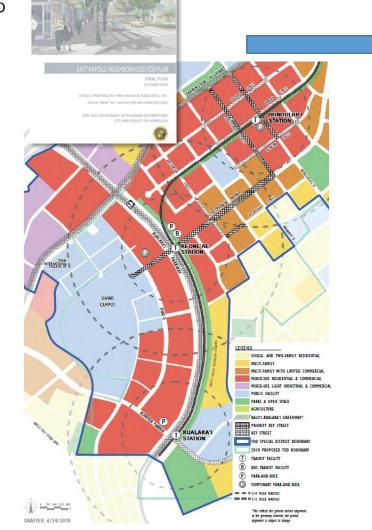
2022

**UHWO Non-Campus Lands Urban Design Plan** - Update

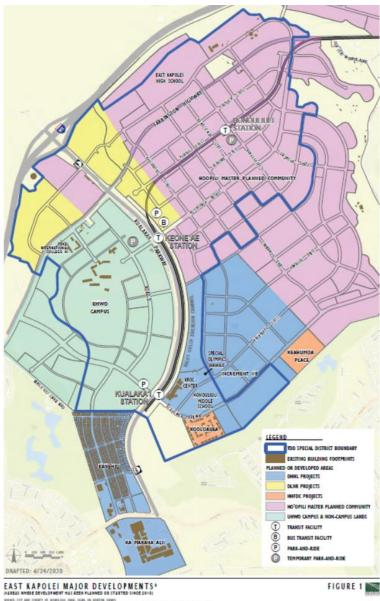








## Request: Update the *UH-West Oahu* Non-Campus Lands Urban Design Plan



# Why?

#### Benefits of updating the UDP for Non-Campus Lands:

- Review East Kapolei development and plans/studies since 2011, and update accordingly.
- Revise UDP districts, uses, densities, and urban design elements.
- Incorporate key principles of the East Kapolei
  Neighborhood TOD Plan and State TOD Strategic Plan.
- Resolve inconsistencies between the standards and guidelines of the UDP and the adopted TOD Special District regulations.
- Collaborate with City on the TOD Special District zoning recommendations to implement the TOD Plan.
- Simplify and facilitate a TOD-supportive design review and permitting process for potential developers and the State by:
  - Reducing redundancies or conflicts between our PRU, UDP and the TOD Special District requirements.
  - Providing developers with an updated and TODfocused urban design framework for the University District Lands.